New data on collembolan fauna of the Karskaya tundra and Polar Urals

Новые данные о фауне коллембол (Collembola) Карской тундры и Полярного Урала

А.А. Taskaeva А.А. Таскаева

Institute of Biology, Komi Science Center, Ural Branch of Russian Academy of Sciences, Kommunisticheskaya str. 28, Syktyvkar 167982 Russia. E-mail: taskaeva@ib.komisc.ru

Институт биологии Коми научного центра Уральского отделения РАН, Коммунистическая 28, Сыктывкар 167982, Россия.

KEY WORDS: springtails, checklist, tundra, northeastern Europe.

КЛЮЧЕВЫЕ СЛОВА: ногохвостки, список видов, тундра, Северо-Восточная Европа.

ABSTRACT. The article provides data on the species composition of collembolans in ecosystems of the Polar Urals and Karskaya tundra (Russia: Komi Republic, Yamalo-Nenets and Nenets Autonomous Districs). In total, 65 species of 44 genera and 15 families of springtails have been recorded in this area.

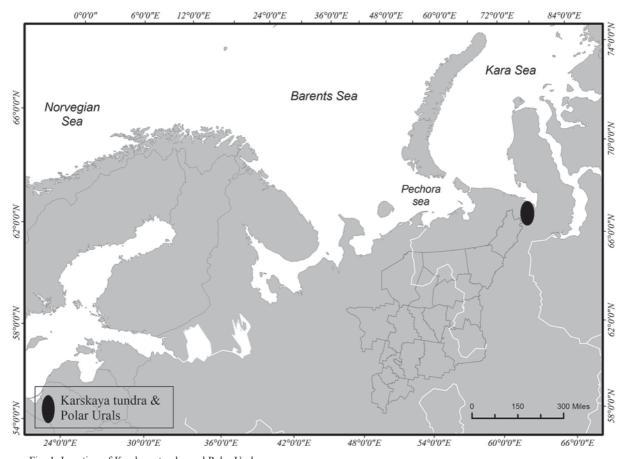
РЕЗЮМЕ. В статье приводятся данные о видовом составе коллембол Полярного Урала и Карской тундры (Россия: Республика Коми, Ямало-Ненецкий и Ненецкий Автономные Округа). Всего в данном районе зарегистрировано 65 видов ногохвосток из 44 родов и 15 семейств.

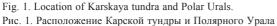
Springtails of the East European tundra have been studied quite well [Babenko et al., 2017]. Most of the works on collembolans in this sector is based on materials collected on the Kanin Peninsula, in the Malozemelskaya and Bolshezemelskaya tundras (including the Kolguev, Dolgii and Vaigach Islands) [Babenko et al., 2017; Taskaeva, Nakul, 2017; Taskaeva et al., 2020]. According to these data, the list of springtails in the East European tundra is quite extensive and includes 198 species. However, there is practically no information on the composition and structure of the collembola fauna of the Karskaya tundra, adjacent to the Bolshezemelskaya tundra from the east and the Polar Urals. It should be added that the extreme northeast of the Bolshezemelskaya tundra and the Polar Urals is of great zoogeographical interest as an area of contact between Siberian and Eastern European, as well as Boreal and Arctic faunistic and floristic complexes [Savinov, 2018].

The first information about springtails of this area date back to the beginning of the 20th century. In the summer of 1909, the expedition under the leadership of O.O. Backlund organized by the Imperial Russian Geographical Society and the Imperial Russian Academy of Sciences spent 4 months exploring the region of the Kara River, the Karskaya tundra, Bajdaratskaya Bay and the River Shchyuchya, in the Arctic tundra of the Yugorsky Peninsula (Polar Ural region) (Figs 1-2). It was financed by the Kuznetsov brothers, who were wealthy tea traders and who both agreed to participate in the expedition. The starting point was the city of Obdorsk (now Salekhard), where the participants of field research arrived on May 22, 1909. The expedition went to the upper reaches of the Khanema river (now River Khan-Mey, a tributary of the River Sob), along the main watershed and a longitudinal valley to the River Shchyuchya, through Lake Shchyuchya, the upper reaches of the River Pyderata (now River Baydarata) and the Minisey Mountain, across the tundra to a mouth of the River Kara, across the tundra along the coast of the Kara Sea, up the valley of the River Baydarata and back to Obdorsk (Salekhard) [Sorokina, Pont, 2014]. As one of the results of this expedition, a list of springtails including 34 species and varieties was published [Linnaniemi, 1919]. Among them a little more than dozen species were found in the Kara tundra and the Polar Urals although only a few of the latter are easily recognizable at present (Table 1). Later studies were carried out only in the Polar Urals, namely in the vicinity of Lake Pagaty located in the forest-tundra [Kolesnikova et al., 2007] and in the tundra zone of the Khrebtovy Preserve [The biological diversity..., 2010]. Based on the results of these works, a list of springtails including 46 species was compiled. Therefore, any information on soil springtails, especially from the extreme northeast of the European sector is of great interest.

We have processed a small collection of collembolas collected by A.I. Taskaev during the expedition

How to cite this article: Taskaeva A.A. 2022. New data on collembolan fauna of the Karskaya tundra and Polar Urals // Russian Entomol. J. Vol.31. No.2. P.101–107. doi: 10.15298/rusentj.31.2.01





along the Kara river in August 2003. The Kara river flows along the border of the Nenetsky and Yamalo-Nenetsky Autonomous districts and Komi Republic. The river is formed in North-Western slopes of the Polar Urals at the confluence of the rivers Bolshaya Kara and Malaya Kara. It flows mainly in a northwestern direction along the Pai-Khoi ridge. The studied area is located on the eastern outskirts of the Zapolyarny District of the Ural mountainous country [Chibilyov, 2012] on the border of the southern and typical tundra subzones. From the mouth of Kara on the coast of the Kara sea the green moss and moss-lichen tundra are most widespread. To the south of the shores from the Kara mouth there are spotted and dwarf shrub tundra. On the banks of the river valleys the shrub, willow, meadow tundra is developed [Martynenko, 1999].

Unfortunately, due to the lost records, it is not possible to give more detailed information about the localities and biotopes where the material was collected. We are only basing ourselves on the labels, according to which five locations were examined. From the oral communication of V.I. Ponomarev, who was a member of the expedition in 2003, the Polar Urals became the starting point of the research (Lake Gnetty, 67°58' N, 65°35' E). The route passed along the Kara river to the Baydaratskaya Bay (68°53' N, 66°35' E) across the lake Komaty (68°07' N, 66°21' E), lake Big Ngosaveito ($68^{\circ}39'$ N, $66^{\circ}09'$ E) and ended near the mouth of the Gromashor river ($68^{\circ}52'$ N, $64^{\circ}53'$ E). The route of the expedition is shown in Fig. 2. However, it was not possible to correlate certain samples with exact localities.

In total, 46 samples were studied and about 5 thousand specimens of collembolans were sorted. Extraction was carried out in the laboratory of the Institute of Biology in the Tullgren funnels at room temperature and natural light for 10 days. Fixator was 70% solution of ethyl alcohol with the addition of glycerin (3%). Identification of springtails was done using the keys [Fjellberg, 1998, 2007; Potapov, 2001; Kaprus et al., 2016 and others].

As a result of a study conducted in 2003, 37 species were found in the vicinity of the Polar Urals and the Karskaya tundra. Taking into account the literature data [Linnaniemi, 1919; Kolesnikova et al., 2007; The biological diversity..., 2010] 65 species from 44 genera and 15 families are known for this territory (Table 2). No new species have been registered for the European North-East of Russia. However, a number of species were noted only as a result of the 1909 expedition (Table 1). The first species is *Podura aquatica* prefering standing water in ponds and along the shores of lakes appears to be generally distributed all over this territory. But in our study it was not found, which is

102

Table 1. List of springtail species found in the Polar Urals and Karskaya tundra (according to the results of the expedition of the Kuznetsov brothers to the Polar Urals in 1909). Таблица 1. Список видов коллембол, обнаруженных на Полярном Урале и Карской тундре (по результатам экспедиции братьсв Кузнецовых на Полярный Урал в 1909 г.)

Species	Expedition stops, localities, number of specimens as given in [Linnaniemi, 1919]	Expedition stops and localities as given in [Sorokina, Pont, 2015]
Podura aquatica L.	Ural: Charawa-Tal (7. VI), 1 Ex.	Valley of the of River Kharava [River Kharbey] (tributary of River Ob) [about 67°08' N, 66°15' E]
Achorutes giganteus (Tullberg)	in der Tundra am Ufer des Kara-Flusses (24. VII), 2 Ex.; in der Tundra unweit vom Ufer des Kara-Flusses (VII), 1 Ex.	Delta of the River Kara [about 69°07' N, 64°54' E]
Onychiurus armatus (Tullberg)	Fluss Niada-jaha, Tundra v. Pyderata (21. VIII), 1 Ex.	Right bank of the River Nyada-yaga, 65 m [tributary of the River Baydarata, 67°53' N, 67°55' E]
Isotoma sensibilis Tullberg	Ural: Chadata-Tal (19. VI), 6 Ex.	South bank of the River Khadata near the Khadata-yugan-lor lakes [67°37' N, 66°10' E]
	Ural: Charawa-Tal (7. VI), 4 Ex.;	Valley of the of River Kharava [River Kharbey] (tributary of River Ob) [about 67008' N 66015' E1
Isotoma violacea Tuliberg	Ural: Chadata-Tal (19. VI), 1 Ex.	South bank of the River Khadata near the Khadata-yugan-lor lakes [67°37' N, 66°10' E]
	Ural: Chadata-Tal (19. VI), 4 Ex.;	South bank of the River Khadata near the Khadata-yugan-lor lakes 167°37' N 66°10' F1.
Isotoma viridis Bourlet, Schott	Karskaja Tundra: Samgy-Pe (13. VII), 9 Ex.; in der Tundra 7 km. vom Ufer des Kara-Flusses (29. VII), 2 Ex.	Upper reaches of the River Kara [about 68°39' N, 65°52' E]; Left tributary of the River Lyubi-Yaga [now Labiyakha, about 69°09' N, 65°10' E]
Isotoma viridis var. annulala Nicolet	Ural: Charawa-Tal (9. VI), 1 Ex.	Upper reaches of River Kharava [River Kharbey] (tributary of River Ob) [about 67°13' N, 66°08' E]
<i>Isotoma viridis</i> var. <i>riparia</i> Nicolet	Karskaja Tundra: Samgy-Pe (13. VII), 4 Ex.; Karskaja Tundra: Kara-Tal (16. VII), 13 Ex.; Karskaja Tundra: Chara-Pe (14. VIII), 28 Ex.	Upper reaches of the River Kara [about 68°39′ N, 65°52′ E]; Right bank of the River Kara, 60 m [about 68°43′ N, 65°27′ E]; Right tributary of the River Pensigou-Yaga (or Pensingou), 60 m
		[about 68°18' N, 67°50' E]
Isotomurus palustris (Müller) f. typica (incl. var. aquatilis).	Karskaja Tundra: Pyderata-Tal (19. VIII), 1 Ex.	Right bank of the River Nyada-yaga, 65 m [tributary of the River Baydarata, 67°53' N, 67°55' E]
Isotomurus palustris var.	in der Tundra, 7 km. vom Ufer des Kara-Flusses (29. VII), 2 Ex.:	Left tributary of the River Lyubi-Yaga [now Labiyakha, about 69°09' N. 65°10' E1:
praxina Reuter	Karskaja Tundra: Pyderata-Tal (19. VIII), 1 Ex.	Right bank of the River Nyada-yaga, 65 m [tributary of the River Baydarata, 67°53' N, 67°55' E]
Corynothrix borealis Tullberg	Chadata-Tal, Ural (19. VI), 2 Ex.	South bank of of the River Khadata near the Khadata-yugan-lor lakes [67°37' N, 66°10' E]
Entomobrya zaitzewi sp.nov.	Fluss Niada-jaha (21. VIII), 18 Ex.	Right bank of the River Nyada-yaga, 65 m [tributary of the River Baydarata, 67°53' N, 67°55' E]
Tomocerus sibiricus (Reuter)	Tundra von Pyderata, Fluss Niada-jaha (21. VIII), 1 Ex.	Right bank of the River Nyada-yaga, 65 m [tributary of the River Baydarata, 67°53' N, 67°55' E]
Sminthurus viridis L. var. picta nov.	Karskaja Tundra: Kara-Tal (16. VII), 15 Ex.	Right bank of the River Kara, 60 m [about $68^{\circ}43'$ N, $65^{\circ}27'$ E]
Dicyrtoma fusca (Luc. Lubb.)	Karskaja Tundra: Pensingou-Fluss (14. VIII), 1 Ex.	Right tributary of the River Pensigou-Yaga (or Pensingou), 60 m [about 68°18' N, 67°50' E]

103

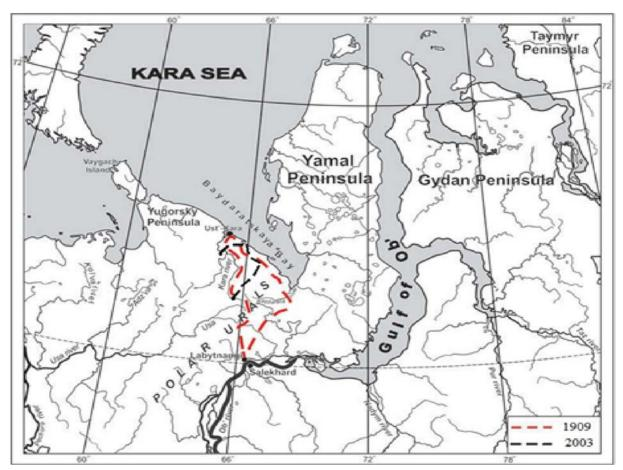


Fig. 2. The route of expeditions: red — an outline of the expedition itinerary by the Kuznetsov brothers to the Polar Urals in 1909; black — an outline of the expedition itinerary by A.I. Taskaev and V.I. Ponomarev along the Kara river in 2003 (the map was taken from: Sorokina, Pont, 2014]. Рис. 2. Маршруты экспедиций: красный — схема маршрута экспедиции братьев Кузнецовых на Полярный Урал в 1909 г.; чёрный — схема маршрута экспедиции А.И. Таскаев и В.И. Пономарева по реке Каре в 2003 г. [карта взята из: Sorokina, Pont, 2014].

possibly due to the lack of samples from such habitats. The other four Siberian species are *Morulina gigantea*, Corynothrix borealis, Himalanura zaitsevi and Tomocerus sibiricus. If the first one was previously recorded singly in East European tundra [Babenko et al., 2017], then the second is noted for Novaya Zemlya, Siberia, North-eastern and Middle Asia, Canada, Alaska and Colorado [Babenko, Fjellberg, 2006]. At the same time, in some "warm" habitats of Severnaya Zemlya, C. borealis reaches the level of subdominance [Babenko, 2018]. The species Himalanura zaitsevi is mainly distributed in West and Middle Siberia, recorded in Taimyr, Yakutia and the Magadan region [Babenko, Fjellberg, 2006]. The existence of Tomocerus sibiricus in the collembolan fauna of the researched territory is quite expected, as previously it was found in the tundra of Vorkuta region [Babenko et al., 2017]. The sixth species, Isotomurus palustris originally described from western Europe is a widespread hydrophile previously found in northeastern Europe only in tidal strips of the Pechora Delta [Taskaeva et al., 2020]. In two more species of Symphypleona, belonging to the genera Sminturus and Dicyrtoma, the species affiliation is doubtful, but the genera are most likely quite adequate. The rest of the species listed in Table 1 obviously need to be confirmed due to radical changes in the group's taxonomy. However, their identification cannot be confirmed as the slides appear to be missing.

The ranges of most of the found species are extensive in longitude (Holarctic, Palearctic, and Ñosmopolitan). An insignificant prevalence of species with the Eastern Palearctic range over the Western Palearctic forms was noted, which is quite natural. It has already been shown earlier that in springtails the "Siberian influence" is much stronger than the "European" one [Makarova et al., 2019]. In terms of latitudinal-zonal groups Boreal, Arctic-Boreal and Polyzonal species predominate. Only a few species with predominantly arctic (Folsomia taimyrica and Morulina gigantea) and arctic-alpine ranges (Folsomia bisetosa and Corynothrix borealis) have been noted. Apparently, such a composition of the fauna is not the prerogative of springtails alone. Thus, for the nearby Yugor Peninsula and Yamal, only one arctic species was recorded among the oribatid mites, while none in the Polar Urals [Melekhina, 2020].

The collected material cannot be interpreted from an ecological point of view, which is due not only to the

Family, species	Occurrence		Range	Literature
	specimens	samples	(Long./Lat.)	data
Tullbergiidae				
Mesaphorura italica (Rusek, 1971)	_	_	WP+G/B	+3
Mesaphorura yosii (Rusek, 1967)	54	7	C/B	_
Onychiuridae				
Hymenaphorura anatolii Pomorski, 2001	36	6	EP/AB?	_
Oligaphorura absoloni (Börner, 1901)	_	_	TH/B	+3
Protaphorura bicampata (Gisin, 1956)	385	8	TP/B	_
Protaphorura boedvarssoni Pomorski, 1993	1	1	WP/AB	+2,3
Protaphorura borealis (Martynova, 1973)	55	6	EP+N/AB?	_
Protaphorura jacutica (Martynova, 1976)	151	9	EP/B	_
Protaphorura pseudovanderdrifti (Gisin, 1957)	_	_	WP+G/B	+3
Protaphorura subarctica (Martynova, 1976)	1	1	EP/AB	_
Supraphorura furcifera (Börner, 1901)	12	4	TP/B	+3
Uralophorura schilovi (Martynova, 1976)	134	6	WP/AB	+3
Poduridae		•		
Podura aquatica Linnaeus, 1758	_	_	C/P	$+^{1}$
Hypogastruridae		•		
Ceratophysella denticulata (Bagnall, 1941)	104	10	C/P	_
Choreutinula inermis (Tullberg, 1871)	1	1	TP/B	+3
Hypogastrura lapponica (Axelson, 1902)	1	1	TP/B	_
Hypogastrura viatica (Tullberg, 1872)	_	_	C/AB?	+2
Willemia anophthalma Börner, 1901	11	6	TH/B	+3
Willemia denisi Mills, 1932	_	_	TH/B	+3
Xenylla sp.	_	_	?	+2
Brachystomellidae		1		1
Brachystomella parvula (Schäffer, 1896)	2	1	C/P	_
Neanuridae	1	1		1
Anurida ellipsoides Stach, 1949	7	2	WP/B	+3
Anurida komi Babenko, 1998	_	_	?	+3
Anurida papillosa (Axelson, 1902)	2	2	?/AB	_
Endonura reticulata (Axelson, 1905)	_	_	TP/B	+2
Friesea mirabilis (Tullberg, 1871)	_	_	C/B	+3
Friesea truncata Cassagnau, 1958	54	11	TP/B	_
Micranurida pygmaea Börner, 1901	_	_	C/B	+3
Morulina gigantea (Tullberg, 1876)	_	_	EP+N/A?	+1
Neanura muscorum (Templeton, 1835)	2	2	TH?/B	+2,3
Pseudachorutes dubius Krausbauer, 1898	_	_	WP/B	+3
Odontellidae		1		1
Xenyllodes armatus Axelson, 1903	61	12	TH/B	+2
Isotomidae				
Agrenia riparia Fjellberg, 1986	27	6	TH/B	+3
Desoria alaskensis (Fjellberg, 1978)	_	_	EP+N/B	+3
Desoria sp. gr. multisetis		_	?	$+^{2}$
Desoria violacea (Tullberg, 1876)	23	10	EP+N/AB	· -
Desoria propinqua (Axelson, 1902)	9	3	TH?/B	_
Folsomia bisetosa Gisin, 1953	331	10	TH/AA?	
Folsomia manolachei Bagnall, 1939	7	1	TP/P	+3
<i>Folsomia palaearctica</i> Potapov et Babenko, 2000	204	5	TH/B	+3
Folsomia quadrioculata (Tullberg, 1871)	2514	25	TH/B	+2,3
Folsomia taimyrica Martynova, 1973	55	7	TH?/A	

Table 2. List of springtail species known for the Karskaya tundra and the Polar Urals. Таблица 2. Список видов коллембол известных для Карской тундры и Полярного Урала.

A.A.Taskaeva

Isotoma anglicana Lubbock, 1873	9	2	TP?/AB?	_
Isotoma viridis Bourlet, 1839			TH/P	$+^{1,2,3}$
Isotomiella minor (Schäffer, 1896)	1	1	C?/B	+3
Isotomurus palustris (Müller, 1776)	_	_	TH?/?	$+^{1}$
Pachyotoma miserabilis Potapov, 2017	3	2	EP/AB?	+2,3
Parisotoma ekmani (Fjellberg, 1977)	2	1	TH/B	$+^{3}$
Parisotoma notabilis (Schäffer, 1896)	399	22	C/P	$+^{3}$
Pseudisotoma sensibilis (Tullberg, 1876)	45	7	TH/AB	$+^{1,3}$
Tetracanthella wahlgreni Axelson, 1907	610	14	WP/AB	$+^{2,3}$
Entomobryidae		-		
Corynothrix borealis (Tullberg, 1877)	_	_	EP+N/AA	$+^{1}$
Entomobrya nivalis (Linnaeus, 1758)	_	_	C?/B	$+^{3}$
Himalanura zaitzewi (Linnaniemi, 1919)	_	_	EP/AB	$+^{1}$
Lepidocyrtus lignorum (Fabricius, 1793)	_	_	TH/P	$+^{2,3}$
Tomoceridae				
Tomocerina minuta (Tullberg, 1876)	1	1	TH/B	$+^{3}$
Tomocerus sibiricus Reuter, 1891	_	_	EP/B	$+^{1}$
Neelidae				
Megalothorax sp. 1 sensu Babenko et al., 2017	1	1	?	_
Sminthurididae				
Sphaeridia pumilis (Krausbauer, 1898)	1	1	TH/P	_
Katiannidae				
Sminthurinus aureus (Lubbock, 1862)	1	1	TP/P	_
Sminthurinus concolor (Meinert, 1896)	-	-	WP+G/AB?	$+^{3}$
Dicyrtomidae				
Dicyrtoma sp.	_	_	?	+1
Sminthuridae				
Allacma fusca (Linnaeus, 1758)	-	-	TH/B	$+^{2}$
Lipothrix lubbocki (Tullberg, 1872)	-	-	TP/B	$+^{3}$
Sminthurus sp.	_	_	?	$+^{1}$
Total	5314	46		

Table 2. List of springtail species known for the Karskaya tundra and the Polar Urals (end). Таблица 2. Список видов коллембол известных для Карской тундры и Полярного Урала (окончание).

NOTES: Long. — longitude: C — cosmopolite, TH — trans-Holarctic, TP — trans-Palaearctic, WP — West Palaearctic, EP — East Palaearctic, N — Nearctic, G — Greenlandic; Lat. — latitude: A — Arctic, AA — Arctic-Alpine, AB — Arctic-Boreal, B — Boreal, P — Polyzonal; Literature data according to: 1 — Linnaniemi [1919], 2 — Kolesnikova et al. [2007], 3 — The biological diversity... [2010]; dash means that species is absent, plus — the species is present. ПРИМЕЧАНИЯ: Long. — долготные группы ареалов: С — космополитная, TH — трансголарктическая, TP —

ПРИМЕЧАНИЯ: Long. — долготные группы ареалов: С — космополитная, ТН — трансголарктическая, ТР — транспалеарктическая, WP — западно-палеарктическая, EP — восточно-палеарктическая, N — неарктическая, G — гренландская; Lat. — широтные группы ареалов: А — арктическая, AA — аркто-альпийская, AB — аркто-бореальная, Б — бореальная, П — полизональная; литературные данные по: 1 — Linnaniemi [1919], 2 — Колесникова и др. [2007], 3 — Биологическое разнообразие..., [2010]; прочерк означает, что вид отсутствует, плюс — вид присутствует.

lack of data on biotopes and localities, but also to its small volume. It is only possible to single out a group of species recorded in all or almost all of the surveyed habitats: *Folsomia quadrioculata, Parisotoma notabilis, Tetracanthella wahlgreni.* All of these species are widespread in both forest and tundra ecosystems.

The total number of species (65) recorded in the Karskaya tundra and the Polar Urals is not high. Moreover, this is the fauna of a fairly large territory, which is obviously distinguished by more diverse landscapes, including both coastal and mountainous areas. Known local faunas within the tundra zone of the east of the Bolshezemelskaya tundra and the nearby Yugorsky Peninsula are much richer: 96 species were identified in the course of long-term work in the Vorkuta region [Konakova et al., 2020], 66 species in the area of Cape Bely Nos [Babenko et al., 2017]. The fauna of Vaigach Island located on the border of the Barents and Kara Seas is almost identical in richness and includes 75 species [Babenko et al., 2017]. Based on this brief comparison with the very few available data, obviously, to conclude that such a low diversity of the surveyed area is most likely associated with a very low level of knowledge. At the same time, the number of springtail species recorded in the local faunas of the Zapolyarny district of the Urals (excluding the Vorkuta region) is quite comparable. For example, 37 species were identified in this study, 35 species were noted in the tundra ecosystems of the "Khrebtovy" Preserve [Kolesnikova et al., 2010], 33 species and 4 varieties are known for the tundra and forest-tundra of the lower reaches of the Ob and the Yamal Peninsula [Stebaeva, 1976; Babenko, 1997].

Thus, the springtail communities of the Kara tundra and the Polar Urals are characterized by poor fauna, which is most likely due to the low level of knowledge of this area, as well as the predominance of boreal species.

Acknowledgements. It is necessary to express my deep gratitude to colleagues who organized the expedition in difficult conditions at high latitudes — my father A.I. Taskaev and V.I. Ponomarev (Syktyvkar, Russia). I thank my colleague A.B. Babenko for carefully reading manuscript and for his helpful remarks. The study was performed within the frames of the Russian State Research Project No. 122040600025-2.

References

- Babenko A.B. 1997. The taxonomy and distribution of the genus *Anurida* (Collembola:Neanuridae) in the northern Palaearctic // European Journal of Entomology. Vol.94. P.511–536.
- Babenko A.B. 2018. Springtails (Collembola) in the Subpolar Landscapes of the Northern Hemisphere // Entomological Review. Vol.98. No.4. P.383–406. doi: 10.1134/S0013873818040012.
- Babenko A.B., Fjellberg A. 2006. Collembola septentrionale. A catalogue of springtails of the Arctic regions. Moscow: KMK Scientific Press Ltd. 190 pp.
- Babenko A.B., Potapov M.B., Taskaeva A.A. 2017. The Collembola fauna of the East-European tundra // Russian Entomological Journal. Vol.26. No.1.P.1–30.
- Chibilyov A.A., Chibilyov Ant.A. 2012. [Urals natural zoning based on latitudinal belts, elevation zones and vertical differentiation of landscapes] // Izvestiya Samarskogo Nauchnogo Tsentra RAN. Vol.14.No.1(6).P.1660–1665 [inRussian].
- Fjellberg A. 1998. The Collembola of Fennoscandia and Denmark // Fauna Entomologica Scandinavica. Vol.35. 184 pp.
- Fjellberg A. 2007. The Collembola of Fennoscandia and Denmark.Part II: Entomobryomorpha and Symphypleona // Fauna Entomologica Scandinavica. Vol.42. Leiden: Brill. 264 pp.
- Kaprus I.J., Weiner W.M., Paoenik G. 2016. Collembola of the genus Protaphorura Absolon, 1901 (Onychiuridae) in the Eastern Palearctic: morphology, distribution, identification key // Zoo-Keys. Vol.620. P.119–150. doi: 10.3897/zookeys.620.9372.

- Kolesnikova A.A., Melekhina E.N., Taskaeva A.A. 2007. [Soil invertebrates] // Bioraznoobrazie ekosistem Polyarnogo Urala. Syktyvkar. P.182–202 [in Russian].
- Konakova T., Kolesnikova A., Taskaeva A. 2020. Soil invertebrate occurrences in European North-East of Russia. Version 1.8. Institute of Biology of Komi Scientific Centre of the Ural Branch of the Russian Academy of Sciences. Occurrence dataset doi: 10.15468/5a8ydf accessed via GBIF.org on 2020-10-07.
- Linnaniemi W.M. 1919. Resultats scientifiques de l'Expedition des freres Kuznecov a L'Oural Arctique en 1909, sous la derection de H. Backlund // Memoires de Academie des Sciences de Russie. VIII serie. Vol.28. No.13. P.1–15. Makarova O.L., Anufriyev V.V., Babenko A.B., Bizin M.S., Glazov
- Makarova O.L., Anufriyev V.V., Babenko A.B., Bizin M.S., Glazov P.M., Kolesnikova A.A., Marusik Yu.M., Tatarinov A.G. 2019. [Fauna of the East European tundra: the input of "Siberian species"] // Byulleten Severo-Vostochnogo Nauchnogo Tsentra DVO RAN. No.1. P.59–71 [in Russian].
- Martynenko V.A. 1999. [Vegetation and flora] // Leda Respubliki Komi. Moscow: Dizain. Informatsia. Kartografia. P.41–47 [in Russian].
- Melekhina E.N. 2020. Analysis of Oribatid Fauna of the East European Tundra with First Reported Data of Subpolar Urals // Diversity. Vol.12. No.235. doi:10.3390/d12060235.
- Potapov M. 2001. Synopses on Palaearctic Collembola. Vol.3. Isotomidae. Görlitz. 601 pp.
- Savinov I.A. 2018. [New materials for flora of vascular plants of the middle stream of Kara river (north-east of the Bolshezemelskaya tundra)]// Acta Biologica Sibirica. Vol.4. No.1. P.52–72 [in Russian].
- Sorokina V.S., Pont A.C. 2015. The localities of Arctic Diptera (Insecta) collected by the Russian Kara Expedition of 1909 // Journal of Natural History. Vol.49. No.25–26. P.15851598. doi: 10.1080/00222933.2014.954021.
- Stebaeva S.K. 1976. [The present level of knowledge of Siberian springtails (Collembola): the zonal aspect] // Trudy Biologicheskogo Instituta Sibirskogo Otdeleniya AN SSSR. No.18. P.85– 133 [in Russian].
- Taskaeva A.A., Nakul G.L. 2017. [Collembola from the Korotaikha river valley of Bolshezemelskaya tundra, Nenetskii Autonomnyi Okrug of Russia] // Euroasian Entomological Journal. Vol.16. No.1. P.57–59 [in Russian].
- Taskaeva A.A., Kolesnikova A.A., Nakul G.L. 2020. Springtails (Hexapoda, Collembola) of some plant communities of the Pechora Delta // Russian Entomological Journal. Vol.29. No.4. P.343–349. doi:10.15298/rusentj.29.4.01.
- [The biological diversity of Komi Republic protected areas]. 2010. Issue 7. [Natural complexes of "Khrebtovy" wildlife Preserve]. Syktyvkar. 140 pp [in Russian].